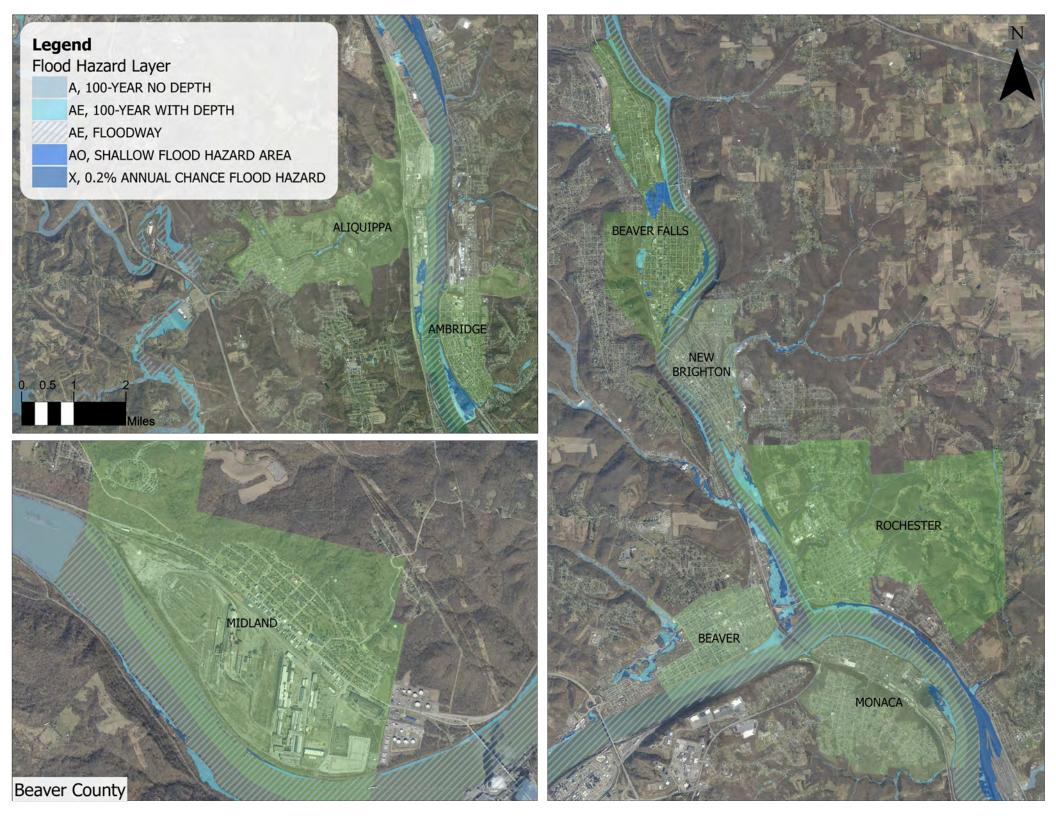


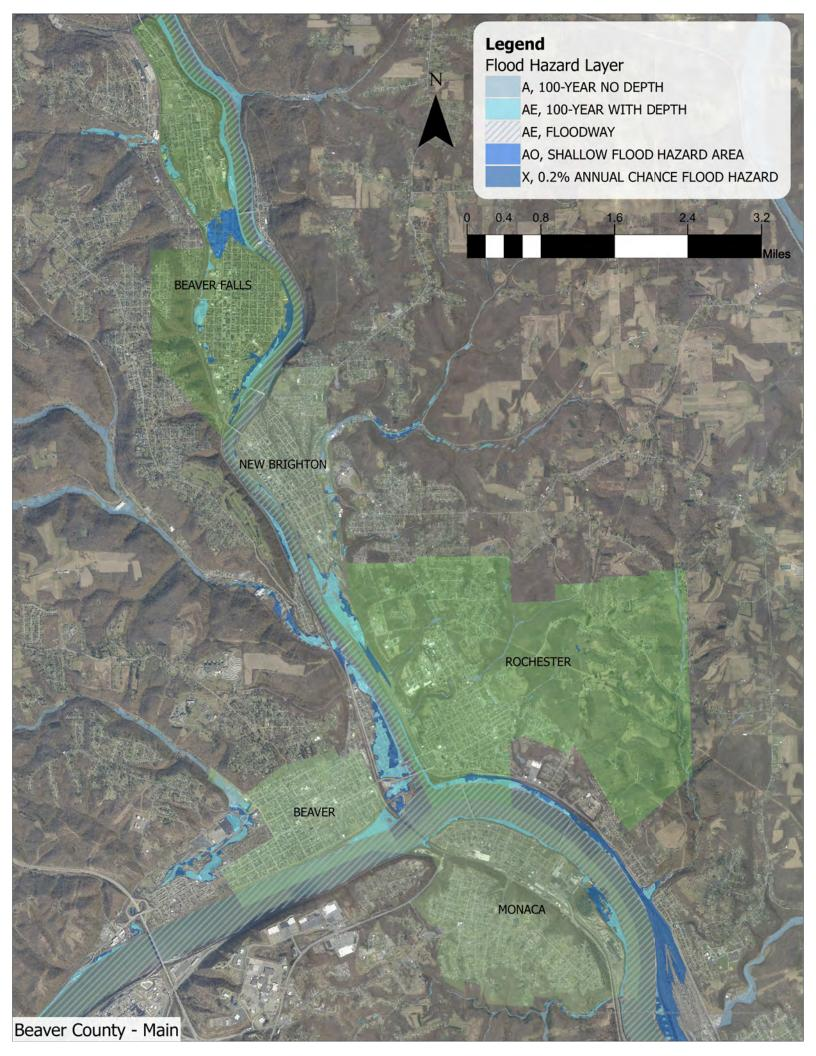
DEINDUSTRIALIZED COMMUNITIES MARKET STUDY Appendix C: Flood Risk Maps

May 2022



Pennsylvania State Historic Preservation Office PENNSYLVANIA HISTORICAL AND MUSEUM COMMISSION







MIDLAND

0.375 0.75

Legend

Flood Hazard Layer

A, 100-YEAR NO DEPTH

AE, 100-YEAR WITH DEPTH

AE, FLOODWAY

AO, SHALLOW FLOOD HAZARD AREA

X, 0.2% ANNUAL CHANCE FLOOD HAZARD

.25

Miles

Beaver County - South

Legend

Flood Hazard Layer A, 100-YEAR NO DEPTH AE, 100-YEAR WITH DEPTH AE, FLOODWAY AO, SHALLOW FLOOD HAZARD AREA X, 0.2% ANNUAL CHANCE FLOOD HAZARD

ALIQUIPPA

1.35

0.9

0.225 0.45

0

AMBRIDGE

Beaver County - Main



 Legend

 Flood Hazard Layer

 A, 100-YEAR NO DEPTH

 AE, 100-YEAR WITH DEPTH

 AE, FLOODWAY

 AO, SHALLOW FLOOD HAZARD AREA

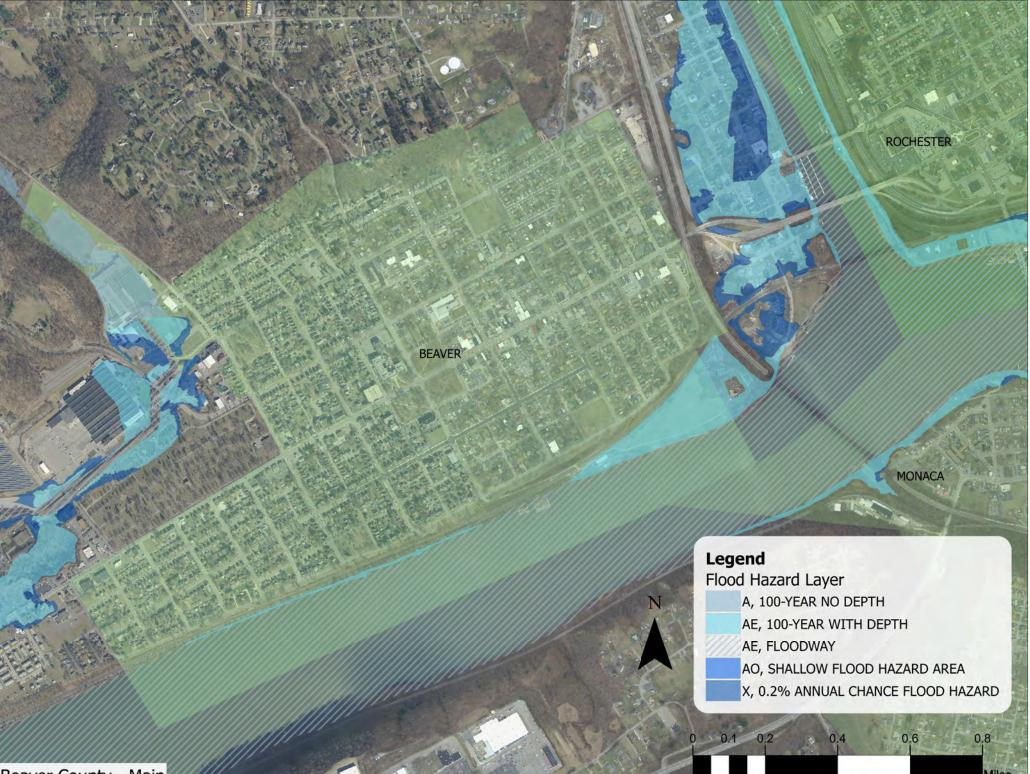
 X, 0.2% ANNUAL CHANCE FLOOD HAZARD

BEAVER FALLS

NEW BRIGHTON 0 0.15 0.3

0.9

0.6





 Legend

 Flood Hazard Layer

 A, 100-YEAR NO DEPTH

 AE, 100-YEAR WITH DEPTH

 AE, FLOODWAY

 AO, SHALLOW FLOOD HAZARD AREA

 X, 0.2% ANNUAL CHANCE FLOOD HAZARD

MIDLAND

0.8

0.6

Beaver County - Main

0.1 0.2



